A LIMITED LIABILITY PARTNERSHIP

### WASHINGTON HARBOUR, SUITE 400 3050 K STREET, NW

#### WASHINGTON, DC 20007

(202) 342-8400

FACSIMILE (202) 342-8451 www.kelleydrye.com

EDWARD A. YORKGITIS, JR. DIRECT LINE:(202) 342-8540 EMAIL:CYORKGITIS@KELLEYDRYE.COM

April 20, 2018

#### BY ECFS

Marlene Dortch, Secretary Federal Communications Commission 445 12<sup>th</sup> Street, SW Washington, DC 20554

#### Re: <u>Elefante Group Notice of Oral *Ex Parte* Presentation; GN Docket Nos.</u> <u>17-183, 14-177, IB Docket Nos. 17-95, WT Docket No. 10-112 and File</u> <u>No. SAT-LOA-20161115-00117</u>

Dear Ms. Dortch:

On April 18, 2018, Christopher DeMarche of Elefante Group, Edward A. Yorkgitis, Jr., of Kelley Drye & Warren LLP, on behalf of Elefante Group, Inc. ("Elefante Group"), and Jennifer Warren, Scott Kotler, and Dr. Michael Hicks, of Lockheed Martin Corporation ("Lockheed Martin") (collectively, the "Representatives") met with Charles Mathias, Blaise Scinto, Linda Chang, Charles Oliver, Janet Young, Tim Hilfiger (on the telephone), Tim Maguire (on the telephone) and Meaghan Ryan of the Wireless Telecommunications Bureau ("WTB") to discuss Elefante Group's plans to deploy persistent stratospheric-based communications and infrastructure and to file a petition for rulemaking to seeking a regulatory framework for the operation and licensing of the Stratospheric-Based Communications Services ("SBCS") of Elefante Group and other operators.

In the meeting, Mr. DeMarche laid out the progress Elefante Group is making, working closely with Lockheed Martin on stratospheric airship and communications payload technologies, in design, development, collaboration, and marketing efforts to enable deployment of its systems in the next several years. Elefante Group's offering of SBCS will support high capacity, extremely spectrally efficient, fixed communications operating compatibly with other incumbent users in the same spectrum. Those offerings will include 5G and 4G marketwide backhaul, enterprise WAN, and fixed wireless access, on a wholesale basis. Elefante Group's stratospheric systems will also support integrated IoT and communications capabilities for a variety of potential applications.

NEW YORK, NY LOS ANGELES, CA HOUSTON, TX AUSTIN, TX CHICAGO, IL PARSIPPANY, NJ STAMFORD, CT BRUSSELS, BELGIUM

> AFFILIATE OFFICE MUMBAI, INDIA

Marlene Dortch April 20, 2018 Page Two

Elefante Group Stratospheric Platform Stations ("STRAPS") are being designed to deliver 1 Tbps broadband infrastructure in each direction to User Terminals ("UTs") within a nominally 70 km radius footprint. By offering such capacity that can be rapidly deployed and upgraded in urban as well as rural areas, Elefante Group will provide capabilities that will be instrumental to achieving many Commission objectives, such as winning the race to 5G and what follows, closing the Digital Divide, supporting reliable communications during and after major weather events and natural disasters, and creating thousands of new American jobs. Elefante Group encourages the Commission to take prudent action now that gives the SBCS – which represents new and innovative technologies and allows for novel services warranting treatment under Section 7 of the Communications Act – access to adequate spectrum. In so doing, the Commission will ensure that this country's next generations of networks that roll out in the coming years will be able to exploit the complementary advantages offered by persistent stratospheric-based communications which are missing from other delivery solutions.

A copy of the written presentation materials used in the meeting is attached hereto (the "Attachment").<sup>1</sup>

Dr. Hicks reviewed the spectrum needs required to meet Elefante Group's performance requirements of the planned SBCS systems and compatibility requirements to operate with incumbent systems. After considerable work over the past year examining a number of spectrum bands, Elefante Group and Lockheed Martin have determined that the 21.5-24.0 and 25.25-27.5 GHz bands present the most suitable candidates for SBCS, specifically for communications between the UTs and the STRAPS. (The 71-76 and 81-86 GHz bands are where Elefante Group plans to deploy fixed feeder links between STRAPS and terrestrial network facilities.)

Dr. Hicks reviewed the considerable number of compatibility analyses that Elefante Group has undertaken in recent months to support the proposed candidate bands. To rigorously consider the prospects for compatible operations while meeting Elefante Group's performance requirements, the Representatives explained that the analyses were undertaken from the starting point of assuming worst case conditions before, if even necessary, moving to consider statistical, risk-based assessments. Elefante Group and Lockheed Martin were pleased to report that, by designing compatibility from the outset into the Elefante Group system, the study results have been extremely positive that deployments can occur practicably with minimal to no impact on current incumbent operations while allowing such incumbent operations to grow and expand even as Elefante Group is deploying its networks. Dr. Hicks focused specific attention on

<sup>&</sup>lt;sup>1</sup> A minor correction in the Attachment has been made to the second-to-last bullet on slide two to conform to the compatibility studies actually reviewed in the slides, namely compatibility between different SBCS systems and between SBCS and Fixed Service systems (rather than Inter-Satellite Service links).

Marlene Dortch April 20, 2018 Page Three

analyses undertaken to demonstrate the anticipated compatibility, following coordination, among multiple non-exclusive SBCS deployments in the same geographic areas in common spectrum. He also explained the compatibility with existing fixed services in the 21.5-23.6 GHz range. The Representatives explained that the regulatory framework that Elefante Group envisions, and Lockheed Martin's analyses support, will be derived from the coordination that occurs among fixed links today. Further, traditional fixed services would be able to continue to deploy, following coordination, in the presence of SBCS system fixed UT links much as they do now in the presence of other fixed links. The Representatives also explained that IMT services would introduce special challenges were they to try to share compatibly with SBCS deployments, not to mention difficulties IMT would have sharing spectrum with other incumbent users of the bands. Elefante Group Representatives underscored that, in contrast, Elefante Group is offering to do something quite uncommon – introduce a high capacity service that will be essential for full deployment of this country's next generation networks that is highly spectrum efficient (~5bps/Hz and reuse of spectrum ~130 times by one STRAPS deployment), in a highly compatible fashion within encumbered spectrum without seeking to have any of the incumbents leave the band or be prevented from future growth.

The Representatives explained that they are in the midst of meeting with incumbent stakeholders in the candidate bands, both non-Federal and Federal to share their compatibility studies.

Elefante Group discussed its preparations to file a petition for rulemaking in the coming weeks to facilitate the deployment of the SBCS as a co-primary Fixed service, outlining the basic elements of the petition as set forth in the Attachment. The scope of the Petition will include both SBCS user links between UTs and STRAPS in the 21.5-24.0 and 25.25-27.5 GHz bands and feeder links in the 71-76 and 81-86 GHz bands. Where Fixed allocations do not already exist, Elefante Group will be seeking changes to the United States Table of Allocations. Elefante Group advocates a regulatory framework that would set technical parameters complementary to and consistent with the goals of compatibility with existing types of operations in the subject bands, including compatibility among diverse types of SBCS deployments. In locations where compatibility may not be achieved solely through adherence to the technical parameters for SBCS, the proposed framework would call for service-area STRAPS and site-specific UT coordination before deployment. Licensing of SBCS should be non-exclusive and on a rolling basis, combined with coordination where required and registration requirements as deployments of STRAPS and UTs occur so that other users of the band - both SBCS operators and incumbent operators – will be able to coordinate and deploy additional facilities in these non-exclusive spectrum bands.

Marlene Dortch April 20, 2018 Page Four

.

Pursuant to Section 1.1206(b) of the Commission's rules, this letter is being filed electronically.

Respectfully submitted,

Z Edward A. Yorkgitis, Jr.

Kelley Drye & Warren LLP 3050 K Street, NW, Suite 400 Washington, DC 20007 (202) 342-8400

Counsel to Elefante Group, Inc.

cc: Charles Mathias Blaise Scinto Linda Chang Charles Oliver Janet Young Tim Hilfiger (on the telephone) Tim Maguire (on the telephone) Meaghan Ryan

# Elefante Group & Lockheed Martin Stratospheric Platform Communications

# 18 April 2018 Meeting with FCC Wireless Telecommunications Bureau





# Agenda



- Elefante Group's Vision and Basic Business Plan
- Basic Characteristics of Elefante Group Airship-Based Operations, Including Spectral Efficiency and Designs to Operate Compatibly with Incumbent Services
- Spectrum Requirements of the Platforms and Terminals and Identify Primary Candidate Bands That Satisfy Performance Requirements and Support Compatible Operations
- Compatibility Analyses Concerning Sharing with Incumbent Fixed Services and Other Stratospheric Operations and Interference Mitigation Where Required
- Overview of Planned FCC Petition for Rulemaking for Stratospheric-Based Communication Services (SBCS)

This presentation was prepared specifically for use in discussions with FCC in connection with Elefante Group and Lockheed Martin positions in present and potential future regulatory proceedings and is not to be used or relied upon for any other purpose.





## **Overview of Vision and Business Plan**

- Elefante Group aspires to be the world leader in transformative persistent stratospheric-based communications and IoT-enabling solutions
- Elefante Group, working closely with Lockheed Martin on the technology, seeks to be the first company to bring new and innovative stratospheric solutions to market
- Elefante Group will deploy a broadband infrastructure that supports 1 Tbps (both directions) wholesale fixed communications
  - 4G/5G Backhaul
  - Enterprise WAN
  - Residential Broadband
  - Sensor & IoT







- Significant investment in high speed broadband infrastructure developed in the USA
- Capability to deploy innovative broadband solutions in both urban and rural areas to help close the Digital Divide
- Enable **densification of 4G, 5G and IoT** with greater flexibility and lower cost
- **Maximizes spectral utilization** with significant frequency reuse and other advanced techniques
- Systems architecture optimized for deriving additional uses in encumbered spectrum while operating compatibly with existing services
- Enablement of continuous market-wide technology upgrades with modular payloads in multiple bands
- Supporting uninterrupted communications during and after major storms and natural disasters and facilitating rapid restoration for public safety and disaster relief
- Will create thousands of US jobs in engineering, construction, and operations







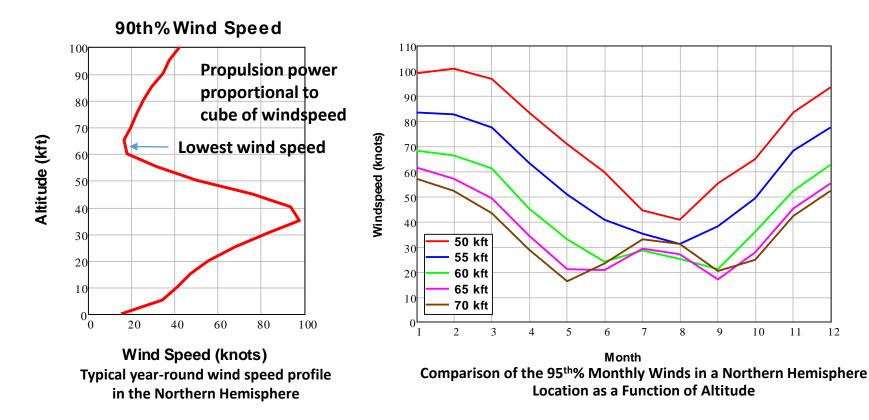
Unmanned Stratospheric Platform Stations (STRAPS) in development by EG/LM:

- Stable-platform at nominally fixed altitude of @ 65kft (19.8 km)
  - Ensures low latency communications (less than 5ms)
  - IoT and high-resolution sensing
  - Above congested airspace and most weather systems
- Nominal coverage of 70 km radius ~15,400 km<sup>2</sup> per platform
- Possess large payload capability (1000+ kg, 10+ kW power)
- Provide substantial capacity and rapid deployment in both urban and rural areas
- Fully recoverable and serviceable and with upgradable payloads
- Utilize hybrid (solar-based and fuel cell) power/propulsion to support maintain nominally fixed location
- Ultra-long mission (> 6 mo. on avg.) on station with 10-15 year life
- Low operating, maintenance, and overall lifecycle costs









<u>Airship</u>: ~65 kft (19.8 km) is the optimum altitude for most locations of interest based on wind speeds and airship payload-carrying capability, and above the weather

<u>Comm Payload</u>: Large potential service area, low latency, low free space path loss permitting high spectral efficiency waveforms

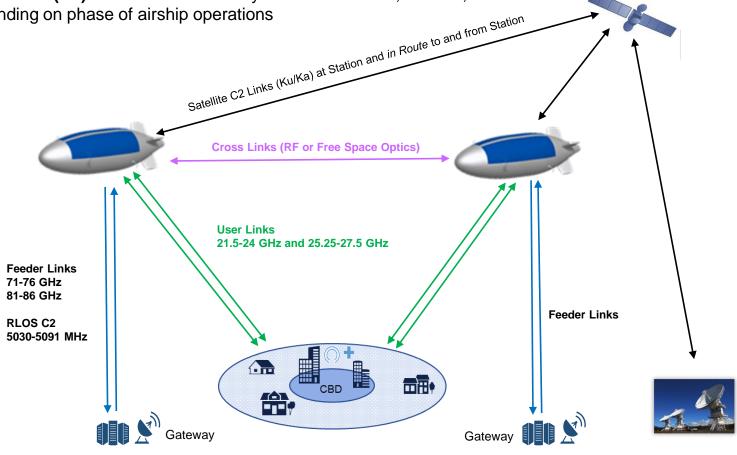




6

## **Communications Architecture**

- User Links Access and transport/backhaul to customers
- Feeder Links Customer to global network / datacenter connections
- Cross Links Inter-platform communication links
- Command and Control (C2) Links Commercially available satellite, in-band, and terrestrial control links depending on phase of airship operations





### Spectrum Requirements



EG reference band plan designed to maximize throughput for an <u>entirely new service</u> while flexibly using spectrum to remain <u>compatible with all existing services</u>

- User Links: Between Platform and Terminals
  - To satisfy performance requirements of 1 Tbps in each direction, operate compatibly with incumbent services, and allow multiple stratospheric solutions, EG and LM have determined the need for 4.75 GHz total spectrum
    - EG reference band plan uses 4x 450 MHz channels in each direction
    - 1.15 GHz additional for protections of incumbent services (alternate channels), flexibility for alternate implementations, guard bands preventing adjacent band and self-interference
  - Highly efficient spectrum reuse ( > 130 times per platform) and spectral efficiency ( > 4 bps/Hz) minimizes spectrum required
- Gateway Links: Platform to Terrestrial Services
  - Platform gateway links will be in the 71-76 and 81-86 GHz bands, reusing the 10 GHz multiple times per platform.





## U.S. Table of Frequency Allocations and Planned Frequency Bands



### EESS (passive) 21.2-21.4 NASA

Federal Table	Non-Federal Table	Intended Use	Federal Table	Non-Federal Table	Intended Use
21.4-22		21.5-22 GHz ONLY	25.25-25.5	25.25-25.5	CPE Downlink/ Uplink
FIXED		CPE <b>Uplink</b> / Downlink	FIXED	Inter-satellite 5.536	
MOBILE			INTER-SATELLITE 5.536 NASA	Standard frequency and time	
22-22.21		CPE Uplink / Downlink	MOBILE	signal-satellite (Earth-to-space)	
FIXED			Standard frequency and time		
MOBILE except aeronautica	al mobile		signal-satellite (Earth-to-space)		
US342			25.5-27	25.5-27	CPE Downlink/ Uplink
22.21-22.5		CPE Uplink / Downlink			
EARTH EXPLORATION-SATE	LLITE (passive) NASA, NOAA		SATELLITE (space-to-Earth)	A Inter-satellite 5.536	
FIXED			INTER-SATELLITE 5.536 NASA	Standard frequency and time	
MOBILE except aeronautica	al mobile		MOBILE DOD	signal-satellite (Earth-to-space)	
RADIO ASTRONOMY	NSF				
SPACE RESEARCH (passive)	NASA		(space-to-Earth)		
US342 US532			Standard frequency and time		
22.5-22.55		CPE Uplink / Downlink	signal-satellite (Earth-to-space)		
FIXED				5.536A US258	
MOBILE			5.536A US258 27-27.5	27-27.5	CPE <b>Downlink</b> / Uplink
US211			FIXED	Inter-satellite 5.536	
22.55-23.15		CPE <b>Uplink</b> / Downlink	INTER-SATELLITE 5.536 NASA	inter satellite 5.550	
FIXED		CPE Opink / Downink	MOBILE DOD		
INTER-SATELLITE US145 US	s278 Iridium, Audacy			4	
MOBILE	DOD		• Flafanta Craun	and Lackbard M	o ntin
SPACE RESEARCH (Earth-to-			📔 🍨 Eleiante Group	and Lockheed Ma	artin
	554667 5155211		undortaking st	udios of compatib	ility with non
US342	NSF		undertaking st	udies of compatib	muy with non-
23.15-23.55		CPE <b>Uplink</b> / Downlink	Federal fixed a	nd ISS sarvicas	
FIXED					
INTER-SATELLITE US145 US	s278 Iridium, Audacy		Services from f	our federal agenc	ies also
MOBILE	DOD			our reactar agene	
23.55-23.6		CPE <b>Uplink</b> / Downlink	identified for c	ompatibility analy	sis and nre-
FIXED				Simplification of a number of	
MOBILE			filing discussion	า	
23.6-24		CPE <b>Uplink</b> / Downlink	U U		
EARTH EXPLORATION-SATE			We are seeking	g information on a	nv additional
RADIO ASTRONOMY US74			-		
SPACE RESEARCH (passive)	NASA		federal or non-	federal uses not i	dentified
US246					Λ
				CKHEED MARTIN /	9
	GROUP			,	1 3

### U.S. Table of Frequency Allocations and Planned Frequency Bands

13		

Federal Table	Non-Federal Table	Intended Use
71-74		(Gateway Downlink)
FIXED		
FIXED-SATELLITE (space-to-Earth)		
MOBILE		
MOBILE-SATELLITE (space-to-Earth)		
115390		
US389	74.70	
74-76	74-76	(Gateway Downlink)
FIXED	FIXED	
FIXED-SATELLITE (space-to-Earth)	FIXED-SATELLITE (space-to-	
MOBILE	Earth)	
Space research (space-to-Earth)	MOBILE	
	BROADCASTING	
	BROADCASTING-SATELLITE	
115200	Space research (space-to-	
US389	Earth)	
	US389	
81-84		(Gateway Uplink)
FIXED		
FIXED-SATELLITE (Earth-to-space) US2	297	
MOBILE		
MOBILE-SATELLITE (Earth-to-space)		
RADIO ASTRONOMY		
Space research (space-to-Earth)		
US161 US342 US389		
84-86		(Gateway Uplink)
		, , , , , , , , , , , , , , , , , , , ,
FIXED		
FIXED FIXED-SATELLITE (Earth-to-space) MOBILE		
FIXED-SATELLITE (Earth-to-space)		
FIXED-SATELLITE (Earth-to-space) MOBILE		

- Elefante Group and Lockheed Martin undertaking studies of compatibility with non-Federal fixed services
- No Federal Agency uses currently identified for compatibility analysis with Elefante Group gateways
- We are seeking information on any federal uses not identified



### Compatibility Analysis Summary – Non-Federal

Org	Other Service	l Itner i ink	Proposed STRAP Band	STRAP Link	EG Plan to Mitigate Interference	Study Results
FWCC	FS	P-P	25.25-27.5	User DL	Not Required	Airship transmission managed below satellite PFD limits per 25.208 (c)
FWCC	FS	P-P	21.5-24.0	User DL	Not Required	Airship transmission managed below satellite PFD limits per 25.208 (c)
FWCC	FS	р-р	25.25-27.5	User UL	Yes	Compatibility Analysis performed for each geographic area; limited site-specific coordination may be needed when UTs located in very close proximity to existing co- channel FS sites
FWCC	FS	Р-Р	21.5-24.0	User UL	Yes	Compatibility Analysis performed for each geographic area; limited site-specific coordination may be needed when UTs located in very close proximity to existing co- channel FS sites
FCC	FS-SBCS	User DL	25.25-27.5	User DL	Not Required	Adjacent SBCS service areas can overlap significantly – not mutually exclusive
FCC	FS-SBCS	User UL	21.5-24.0	User UL	Not Required	Adjacent SBCS service areas can overlap significantly – not mutually exclusive
Iridium	ISS	LEO->LEO	21.5-24.0	User UL	Not Required	Protection Criteria met under all conditions

Audacy ISS MEO->LEO 21.5-24.0 User UL Not Required Anticipate Protection Criteria met (pending analysis with Audacy receive characteristics)





Org	Other Service	Othor Link	Proposed STRAP Band	STRAP Link	EG Plan to Mitigate Interference	Study Results
DOD	MS	Aero-> Ground	25.25-27.5	User DL	Not Required	Minimal likelihood of interference
DOD	MS	Ground->Aero	21.5-24.0	User DL	Not Required	Minimal likelihood of interference
DOD	MS	Aero->Ground	25.25-27.5	User UL	Not Required	Minimal likelihood of interference
DOD	MS	Ground->Aero	21.5-24.0	User UL	Yes	Coordination/cooperation when <150 km of separation

NASA	ISS (DRS RTN)	NGSO->GSO	25.25-27.5	User DL	Not Required	Protection Criteria met under all conditions
NASA	ISS (DRS FWD)	GSO->NGSO	21.5-24.0	User DL	Not Required	Protection Criteria met under all conditions
NASA	ISS (DRS RTN)	NGSO->GSO	25.25-27.5	User UL	Not Required	Protection Criteria met under all conditions
NASA	ISS (DRS FWD)	GSO->NGSO	21.5-24.0	User UL	Not Required	Protection Criteria met under all conditions
NASA	EESS	GSO->ES	25.25-27.5	User DL	Yes	Airship can be placed to avoid interference assuming basic mission info available
NASA	EESS	GSO->ES	25.25-27.5	User UL	Yes	UTs placed relative to ES to avoid interference assuming basic mission info available
NASA	EESS	NGSO->ES	25.25-27.5	User DL	Yes	Airship can be placed to avoid interference assuming basic mission info available
NASA	EESS	NGSO->ES	25.25-27.5	User UL	Yes	UTs placed relative to ES to avoid interference assuming basic mission info available
NASA	SRS	Space->ES	25.25-27.5	User DL	Yes	Airship can be placed to avoid interference assuming basic mission info available
NASA	SRS	Space->ES	25.25-27.5	User UL	Yes	UTs placed relative to ES to avoid interference assuming basic mission info available
NASA	EESS	Passive sensors	21.5-24.0	User UL	Not Required	Determined proposed isolation criteria for 21.2-21.4, 22.21-22.5, 23.6-24 GHz

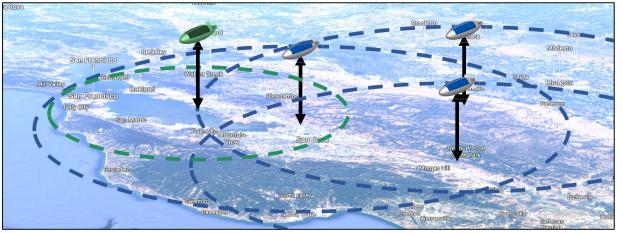
NSF	RAS	RAS passive	25.25-27.5	User DL	Not Required	Determined proposed isolation criteria for 23.6-24 GHz adjacent band
NSF	RAS	RAS passive	21.5-24.0	User UL	Not Required	Determined proposed isolation criteria for 23.6-24 GHz adjacent band





### SBCS Peer to Peer Compatibility

- Spectrum Utilization Is Maximized by Multiple Platform Re-use
- Stratospheric platform geometry permits complete spectrum re-use on a coordinated basis
- Analysis in downlink and uplink directions both show sufficient positive margin for overlapping systems following proposed regulations
- Example DL analysis with EG reference system and system from ITU working party 5C
- Carrier to interferer ratio of both systems remains high enough to permit 5.9 bps/Hz with centers separated at most 40 km and airships separated at most 25 km



Relying on spatial diversity, multiple airships can serve overlapping geographic areas in the same frequency bands

Interferer carrier to interferer ratio (dB) Both at maximum PFD (including outside service area) and worst case geometry Overlap is 40.7401% Interferer Area, 79.8276% Victim Area Stations separated by 40 km, Worst case geometry

-60

-40

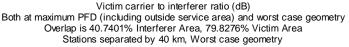
-20

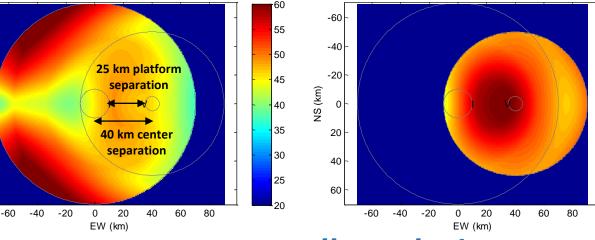
0

20

40

60





SBCS service areas are not mutually exclusive



55

50

45

40

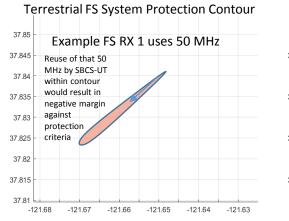
35

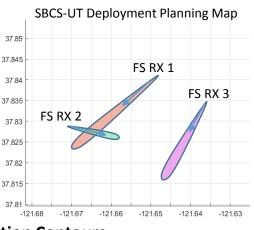
30

25

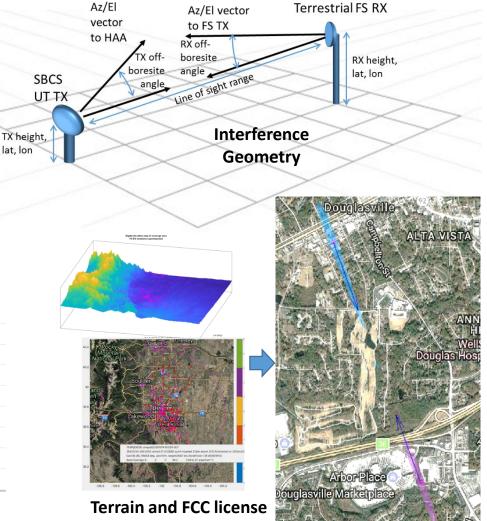
### FS Point to Point over 21.5-23.6 GHz– Interference from EG System User Uplink Interference Geometry & Analysis Results

- SBCS-UT antennas have high rolloff and elevation angle – present low EIRP to terrestrial receivers
- Analysis determines protection contour for each licensed receiver
  - UT in contour cannot reuse RX licensed channels
  - Allows pre-coordination for rapid deployment
- Protection contours are small enough that SBCS network controller can assign bands to UTs based on constraints that honor coordinations





**Notional Protection Contours** 



Terrain and FCC license database data used to evaluate realistic protection contours

FS fully protected by coordinating constraints on UT location and/or spectrum

LOCKHEED MARTIN

# Petition for Rulemaking

- Scope: Limited to SBCS User Links (21.5-24.0, 25.25-27.5 GHz) and Feeder Links (70/80 GHz)
- Seek new primary FIXED allocations or footnotes in the 23.6-24.00 and 25.25-27.5 GHz bands
  - New allocations could be limited to stratospheric-based communications service (SBCS) operations, if appropriate
- Service and operational rules for non-exclusive systems operating as a FIXED service in both urban and rural areas
- Foundation for SBCS would be compatibility with incumbent operators in shared spectrum
  - Proposed technical rules will ensure compatibility with incumbents in many scenarios (e.g., ISS, EESS, some AMS)
  - Proposed rules would provide for coordination with other Fixed Services in 21.5-23.6 GHz range and in E-Band in fashion consistent with current framework with slight modifications
  - Proposed rules would provide for service-area specific coordination with incumbents where necessary (AMS, EESS, SRS, RAS)

### SBCS offers new technologies and services meriting Section 7 treatment of the Petition and the ensuing rulemaking

- SBCS licensing rules should provide for non-exclusive SBCS assignments
  - Through coordination, multiple SBCS systems can serve the same geography in the same bands
  - No mutual exclusivity
    - In UL bands, would also share with "traditional" Fixed Services
  - SBCS licenses should be granted on a rolling-wide area basis (REAs)
    - STRAPS and User Terminal links (uplinks) should be registered prior to deployment
  - Appropriate rural commitments should be considered
- Bringing-into-use obligations, discontinuance rules, and transfer restrictions
- Licensees can choose to operate as a private carrier or a common carrier







- Continue briefings with Federal and non-Federal stakeholders
- File Petition for Rulemaking
- EG and Lockheed Martin plan to implement experimental licensing plan providing demonstrations of capabilities and compatibility and leading to deployment of airship prototype in next few years



