A LIMITED LIABILITY PARTNERSHIP

WASHINGTON HARBOUR, SUITE 400 3050 K STREET, NW

WASHINGTON, DC 20007

(202) 342-8400

FACSIMILE (202) 342-8451 www.kelleydrye.com

EDWARD A. YORKGITIS, JR. DIRECT LINE:(202) 342-8540 EMAIL:CYORKGITIS@KELLEYDRYE.COM

April 20, 2018

#### By ECFS

Marlene Dortch, Secretary Federal Communications Commission 445 12<sup>th</sup> Street, SW Washington, DC 20554

### Re: <u>Elefante Group Notice of Oral *Ex Parte* Presentation; GN Docket Nos.</u> <u>17-183, 14-177, IB Docket Nos. 17-95, WT Docket No. 10-112 and File</u> <u>No. SAT-LOA-20161115-00117</u>

Dear Ms. Dortch:

On April 18, 2018, Christopher DeMarche of Elefante Group, Edward A. Yorkgitis, Jr., of Kelley Drye & Warren LLP, on behalf of Elefante Group, Inc. ("Elefante Group"), and Scott Kotler and Dr. Michael Hicks, of Lockheed Martin Corporation ("Lockheed Martin") (collectively, the "Representatives") met with Thomas Sullivan, Troy Tanner, Jim Schlichting, Jennifer Gilsenan, Jose Albuquerque, Karl Kensinger, Kerry Murray, Dante Ibarra, and Michael Mullinix of the International Bureau ("IB") to discuss Elefante Group's plans to deploy persistent stratospheric-based communications and infrastructure and to file a petition for rulemaking to seeking a regulatory framework for the operation and licensing of the Stratospheric-Based Communications Services ("SBCS") of Elefante Group and other operators.

In the meeting, Mr. DeMarche laid out the progress Elefante Group is making, working closely with Lockheed Martin on stratospheric airship and communications payload technologies, in design, development, collaboration, and marketing efforts to enable deployment of its systems in the next several years. Elefante Group's offering of SBCS will support high capacity, extremely spectrally efficient, fixed communications operating compatibly with other incumbent users in the same spectrum. Those offerings will include 5G and 4G marketwide backhaul, enterprise WAN, and fixed wireless access, on a wholesale basis. Elefante Group's stratospheric systems will also support integrated IoT and communications capabilities for a variety of potential applications.

NEW YORK, NY LOS ANGELES, CA HOUSTON, TX AUSTIN, TX CHICAGO, IL PARSIPPANY, NJ STAMFORD, CT BRUSSELS, BELGIUM

> AFFILIATE OFFICE MUMBAI, INDIA

Marlene Dortch April 20, 2018 Page Two

Elefante Group Stratospheric Platform Stations ("STRAPS") are being designed to deliver 1 Tbps broadband infrastructure in each direction to User Terminals ("UTs") within a nominally 70 km radius footprint. By offering such capacity that can be rapidly deployed and upgraded in urban as well as rural areas, Elefante Group will provide capabilities that will be instrumental to achieving many Commission objectives, such as winning the race to 5G and what follows, closing the Digital Divide, supporting reliable communications during and after major weather events and natural disasters, and creating thousands of new American jobs. Elefante Group encourages the Commission to take prudent action now that gives the SBCS – which represents new and innovative technologies and allows for novel services warranting treatment under Section 7 of the Communications Act – access to adequate spectrum. In so doing, the Commission will ensure that this country's next generations of networks that roll out in the coming years will be able to exploit the complementary advantages offered by persistent stratospheric-based communications which are missing from other delivery solutions.

A copy of the written presentation materials used in the meeting is attached hereto (the "Attachment").

Dr. Hicks reviewed the spectrum needs required to meet Elefante Group's performance requirements of the planned SBCS systems and compatibility requirements to operate with incumbent systems. After considerable work over the past year examining a number of spectrum bands, Elefante Group and Lockheed Martin have determined that the 21.5-24.0 and 25.25-27.5 GHz bands present the most suitable candidates for SBCS, specifically for communications between the UTs and the STRAPS. (The 71-76 and 81-86 GHz bands are where Elefante Group plans to deploy fixed feeder links between STRAPS and terrestrial network facilities.)

Dr. Hicks reviewed the considerable compatibility analyses that Elefante Group has undertaken in recent months to support the proposed candidate bands. To rigorously consider the prospects for compatible operations while meeting Elefante Group's performance requirements, the Representatives explained that the analyses were undertaken from the starting point of assuming worst case conditions before, if even necessary, moving to consider statistical, risk-based assessments. Elefante Group and Lockheed Martin were pleased to report that, by designing compatibility from the outset into the Elefante Group system, the study results have been extremely positive that deployments can occur practicably with minimal to no impact on current incumbent operations while allowing such incumbent operations to grow and expand even as Elefante Group is deploying its networks. Dr. Hicks focused specific attention on analyses undertaken to demonstrate compatibility with existing and proposed inter-satellite links, both non-Federal and Federal, in the 23 GHz and 26 GHz bands. The Representatives also discussed the analysis Lockheed Martin and Elefante Group have undertaken to examine the non-exclusive deployment of multiple SBCS deployments in the same geographic area in

Marlene Dortch April 20, 2018 Page Three

common spectrum, as well as the compatibility of the proposed SBCS deployments with the Earth Exploration Satellite Services ("EESS").

The Representatives explained that they are in the midst of meeting with incumbent stakeholders in the candidate bands, both non-Federal and Federal to share their compatibility studies.

Elefante Group discussed its preparations to file a petition for rulemaking in the coming weeks to facilitate the deployment of the SBCS as a co-primary Fixed service, outlining the basic elements of the petition as set forth in the Attachment. The scope of the Petition will include both SBCS user links between UTs and STRAPS in the 21.5-24.0 and 25.25-27.5 GHz bands and feeder links in the 71-76 and 81-86 GHz bands. Where Fixed allocations do not already exist, Elefante Group will be seeking changes to the United States Table of Allocations. Elefante Group advocates a regulatory framework that would set technical parameters complementary to and consistent with the goals of compatibility with existing types of operations in the subject bands, including compatibility among diverse types of SBCS deployments. In locations where compatibility may not be achieved solely through adherence to the technical parameters for SBCS, the proposed framework would call for service-area STRAPS and site-specific UT coordination before deployment. Licensing of SBCS should be non-exclusive and on a rolling basis, combined with coordination where required and registration requirements as deployments of STRAPS and UTs occur so that other users of the band – both SBCS operators and incumbent operators – will be able to coordinate and deploy additional facilities in these non-exclusive spectrum bands.

Marlene Dortch April 20, 2018 Page Four

Pursuant to Section 1.1206(b) of the Commission's rules, this letter is being filed electronically.

Respectfully submitted,

Edward A. Yorkgitis, Jr. Kelley Drye & Warren LLP 3050 K Street, NW, Suite 400 Washington, DC 20007 (202) 342-8400

Counsel to Elefante Group, Inc.

cc: Thomas Sullivan Troy Tanner Jim Schlichting Jennifer Gilsenan Jose Albuquerque Karl Kensinger Kerry Murray Dante Ibarra Michael Mullinix Elefante Group & Lockheed Martin Stratospheric Platform Communications: Compatibility Studies

18 April 2018 Meeting with FCC International Bureau





## Agenda



- Elefante Group's Vision and Basic Business Plan
- Basic Characteristics of Elefante Group Airship-Based Operations, Including Spectral Efficiency and Designs to Operate Compatibly with Incumbent Services
- Spectrum Requirements of the Platforms and Terminals and Identify Primary Candidate Bands That Satisfy Performance Requirements and Support Compatible Operations
- Compatibility Analyses Concerning Sharing with Incumbent ISS users and Interference Mitigation Where Required
- Overview of Planned FCC Petition for Rulemaking for Stratospheric-Based Communication Services (SBCS)

This presentation was prepared specifically for use in discussions with FCC in connection with Elefante Group and Lockheed Martin positions in present and potential future regulatory proceedings and is not to be used or relied upon for any other purpose.



## **Overview of Vision and Business Plan**

- Elefante Group aspires to be the world leader in transformative persistent stratospheric-based communications and IoT-enabling solutions
- Elefante Group, working closely with Lockheed Martin on the technology, seeks to be the first company to bring new and innovative stratospheric solutions to market
- Elefante Group will deploy a broadband infrastructure that supports 1 Tbps (both directions) wholesale fixed communications
  - 4G/5G Backhaul
  - Enterprise WAN
  - Residential Broadband
  - Sensor & IoT







- Significant investment in high speed broadband infrastructure developed in the USA
- Capability to deploy innovative broadband solutions in both urban and rural areas to help close the Digital Divide
- Enable **densification of 4G, 5G and IoT** with greater flexibility and lower cost
- **Maximizes spectral utilization** with significant frequency reuse and other advanced techniques
- Systems architecture optimized for deriving additional uses in encumbered spectrum while operating compatibly with existing services
- Enablement of continuous market-wide technology upgrades with modular payloads in multiple bands
- Supporting uninterrupted communications during and after major storms and natural disasters and facilitating rapid restoration for public safety and disaster relief
- Will create thousands of US jobs in engineering, construction, and operations







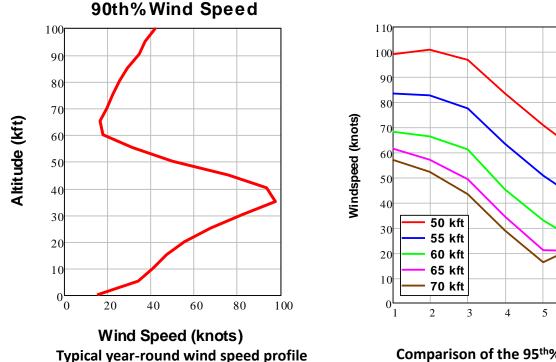
Unmanned Stratospheric Platform Stations (STRAPS) in development by EG/LM:

- Stable-platform at nominally fixed altitude of @ 65kft (19.8 km)
  - Ensures low latency communications (less than 5ms)
  - IoT and high-resolution sensing
  - Above congested airspace and most weather systems
- Nominal coverage of 70 km radius ~15,400 km<sup>2</sup> per platform
- Possess large payload capability (1000+ kg, 10+ kW power)
- Provide substantial capacity and rapid deployment in both urban and rural areas
- Fully recoverable and serviceable and with upgradable payloads
- Utilize hybrid (solar-based and fuel cell) power/propulsion to support maintain nominally fixed location
- Ultra-long mission (> 6 mo. on avg.) on station with 10-15 year life
- Low operating, maintenance, and overall lifecycle costs









in the Northern Hemisphere

Month Comparison of the 95<sup>th</sup>% Monthly Winds in a Northern Hemisphere Location as a Function of Altitude

6

7

8

9

10

11

12

<u>Airship</u>: ~65 kft (19.8 km) is the optimum altitude for most locations of interest based on wind speeds and airship payload-carrying capability, and above the weather

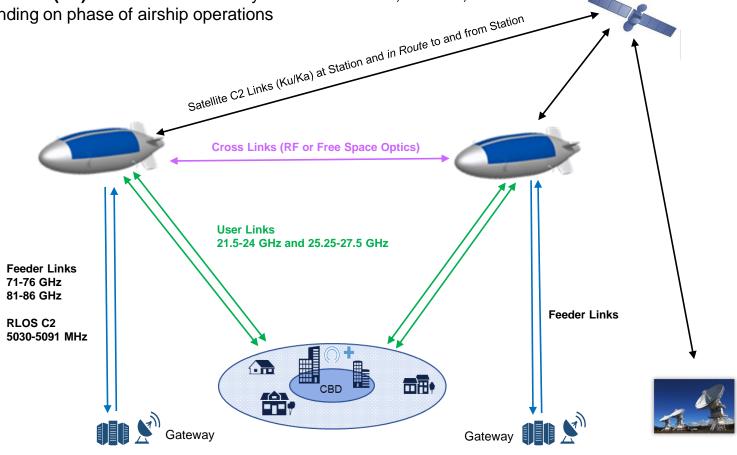
<u>Comm Payload</u>: Large potential service area, low latency, low free space path loss permitting high spectral efficiency waveforms





## **Communications Architecture**

- User Links Access and transport/backhaul to customers
- Feeder Links Customer to global network / datacenter connections
- Cross Links Inter-platform communication links
- Command and Control (C2) Links Commercially available satellite, in-band, and terrestrial control links depending on phase of airship operations





# Spectrum Requirements



EG reference band plan designed to maximize throughput for an <u>entirely new service</u> while flexibly using spectrum to remain <u>compatible with all existing services</u>

- User Links: Between Platform and Terminals
  - To satisfy performance requirements of 1 Tbps in each direction, operate compatibly with incumbent services, and allow multiple stratospheric solutions, EG and LM have determined the need for 4.75 GHz total spectrum
    - EG reference band plan uses 4x 450 MHz channels in each direction
    - 1.15 GHz additional for protections of incumbent services (alternate channels), flexibility for alternate implementations, guard bands preventing adjacent band and self-interference
  - Highly efficient spectrum reuse ( > 130 times per platform) and spectral efficiency ( > 4 bps/Hz) minimizes spectrum required
- Gateway Links: Platform to Terrestrial Services
  - Platform gateway links will be in the 71-76 and 81-86 GHz bands, reusing the 10 GHz multiple times per platform.





## U.S. Table of Frequency Allocations and Planned Frequency Bands



### EESS (passive) 21.2-21.4 NASA

Federal Table	Non-Federal Table	Intended Use	Federal Table	Non-Federal Table	Intended Use
21.4-22		21.5-22 GHz ONLY	25.25-25.5	25.25-25.5	CPE Downlink/ Uplink
FIXED		CPE <b>Uplink</b> / Downlink	FIXED	Inter-satellite 5.536	
MOBILE			INTER-SATELLITE 5.536 NASA	Standard frequency and time	
22-22.21		CPE Uplink / Downlink	MOBILE	signal-satellite (Earth-to-space)	
FIXED			Standard frequency and time		
MOBILE except aeronautica	al mobile		signal-satellite (Earth-to-space)		
US342			25.5-27	25.5-27	CPE <b>Downlink</b> / Uplink
22.21-22.5		CPE Uplink / Downlink	LANTI LA LONATION	SI ACE RESEARCH	
EARTH EXPLORATION-SATE	ELLITE (passive) NASA, NOAA		SATELLITE (space-to-Earth)	Inter-satellite 5.536	
FIXED			INTER-SATELLITE 5.536 NASA	Standard frequency and time	
MOBILE except aeronautic	al mobile		MOBILE DOD	signal-satellite (Earth-to-space)	
RADIO ASTRONOMY	NSF				
SPACE RESEARCH (passive)	NASA		(space-to-Earth)		
US342 US532			Standard frequency and time		
22.5-22.55		CPE <b>Uplink</b> / Downlink	signal-satellite (Earth-to-space)		
FIXED			5.536A US258	5.536A US258	
MOBILE			27-27.5	27-27.5	CPE <b>Downlink</b> / Uplink
US211			FIXED	Inter-satellite 5.536	
22.55-23.15		CPE <b>Uplink</b> / Downlink	INTER-SATELLITE 5.536 NASA		
FIXED		CPE Opinik / Downink	MOBILE		
INTER-SATELLITE US145 U	Iridium, Audacy			•	ł
MOBILE	DOD		Elefante Croup	and Lackbaad M	ortin
SPACE RESEARCH (Earth-to			Elefante Group	and Lockheed Ma	dittii
			undortaking stu	udies of compatib	ility with non
US342	NSF			ules of compatib	muy with non-
23.15-23.55		CPE <b>Uplink</b> / Downlink	Federal ISS and	fixed services	
FIXED					
INTER-SATELLITE US145 U	Iridium, Audacy		<ul> <li>Services from from from from from from from from</li></ul>	our federal agenc	ies also
MOBILE	DOD		-	•	
23.55-23.6		CPE <b>Uplink</b> / Downlink	identified for co	ompatibility analy	sis and pre-
FIXED					
MOBILE			filing discussior	ו	
23.6-24		CPE <b>Uplink</b> / Downlink			
EARTH EXPLORATION-SATE			We are seeking	; information on a	ny additional
RADIO ASTRONOMY US74 SPACE RESEARCH (passive)					•
	NASA		federal or non-	federal uses not id	dentified
US246					Λ
			L 0 C	KHEED MARTIN	9
	GROUP				

### U.S. Table of Frequency Allocations and Planned Frequency Bands

/	CA I	

Federal Table	Non-Federal Table	Intended Use
71-74 FIXED FIXED-SATELLITE (space-to-Earth) MOBILE MOBILE-SATELLITE (space-to-Earth) US389		(Gateway Downlink)
74-76	74-76	(Gateway Downlink)
FIXED FIXED-SATELLITE (space-to-Earth) MOBILE Space research (space-to-Earth)	FIXED FIXED-SATELLITE (space-to- Earth) MOBILE BROADCASTING BROADCASTING-SATELLITE Space research (space-to-	
US389	Earth) US389	
81-84 FIXED FIXED-SATELLITE (Earth-to-space) US2 MOBILE MOBILE-SATELLITE (Earth-to-space) RADIO ASTRONOMY Space research (space-to-Earth) US161 US342 US389	97	(Gateway Uplink)
84-86 FIXED FIXED-SATELLITE (Earth-to-space) MOBILE RADIO ASTRONOMY		(Gateway Uplink)

- Elefante Group and Lockheed Martin undertaking studies of compatibility with non-Federal fixed services
- No Federal Agency uses currently identified for compatibility analysis with Elefante Group gateways
- We are seeking information on any uses not identified



### Compatibility Analysis Summary – Non-Federal

	1
	ind se
	A Charles
19 100 198	and the second

Org	Other Service	Other Link	Proposed STRAP Band	STRAP Link	EG Plan to Mitigate Interference	Study Results
Iridium	ISS	LEO->LEO	21.5-24.0	User UL	Not Required	Protection Criteria met under all conditions
Audacy	ISS	MEO->LEO	21.5-24.0	User UL	Not Required	Anticipate Protection Criteria met (pending analysis with Audacy receive characteristics)
FWCC	FS	P-P	25.25-27.5	User DL	Not Required	Airship transmission managed below satellite PFD limits per 25.208 (c)
FWCC	FS	P-P	21.5-24.0	User DL	Not Required	Airship transmission managed below satellite PFD limits per 25.208 (c)
FWCC	FS	Р-Р	25.25-27.5	User UL	Yes	Compatibility Analysis performed for each geographic area; limited site-specific coordination may be needed when UTs located in very close proximity to existing co- channel FS sites
FWCC	FS	Р-Р	21.5-24.0	User UL	Yes	Compatibility Analysis performed for each geographic area; limited site-specific coordination may be needed when UTs located in very close proximity to existing co- channel FS sites
Peer	FS-SBCS	User DL	25.25-27.5	User DL	Not Required	Adjacent STRAPS service areas can overlap significantly – not mutually exclusive
Peer	FS-SBCS	User UL	21.5-24.0	User UL	Not Required	Adjacent STRAPS service areas can overlap significantly – not mutually exclusive





11

Org	Other Service	Othor Link	Proposed STRAP Band	STRAP Link	EG Plan to Mitigate Interference	Study Results
DOD	MS	Aero-> Ground	25.25-27.5	User DL	Not Required	Minimal likelihood of interference
DOD	MS	Ground->Aero	21.5-24.0	User DL	Not Required	Minimal likelihood of interference
DOD	MS	Aero->Ground	25.25-27.5	User UL	Not Required	Minimal likelihood of interference
DOD	MS	Ground->Aero	21.5-24.0	User UL	Yes	Coordination/cooperation when <150 km of separation

NASA	ISS (DRS RTN)	NGSO->GSO	25.25-27.5	User DL	Not Required	Protection Criteria met under all conditions
NASA	ISS (DRS FWD)	GSO->NGSO	21.5-24.0	User DL	Not Required	Protection Criteria met under all conditions
NASA	ISS (DRS RTN)	NGSO->GSO	25.25-27.5	User UL	Not Required	Protection Criteria met under all conditions
NASA	ISS (DRS FWD)	GSO->NGSO	21.5-24.0	User UL	Not Required	Protection Criteria met under all conditions
NASA	EESS	GSO->ES	25.25-27.5	User DL	Yes	Airship can be placed to avoid interference assuming basic mission info available
NASA	EESS	GSO->ES	25.25-27.5	User UL	Yes	UTs placed relative to ES to avoid interference assuming basic mission info available
NASA	EESS	NGSO->ES	25.25-27.5	User DL	Yes	Airship can be placed to avoid interference assuming basic mission info available
NASA	EESS	NGSO->ES	25.25-27.5	User UL	Yes	UTs placed relative to ES to avoid interference assuming basic mission info available
NASA	SRS	Space->ES	25.25-27.5	User DL	Yes	Airship can be placed to avoid interference assuming basic mission info available
NASA	SRS	Space->ES	25.25-27.5	User UL	Yes	UTs placed relative to ES to avoid interference assuming basic mission info available
NASA	EESS	Passive sensors	21.5-24.0	User UL	Not Required	Determined proposed isolation criteria for 21.2-21.4, 22.21-22.5, 23.6-24 GHz

NSF	RAS	RAS passive	25.25-27.5	User DL	Not Required	Determined proposed isolation criteria for 23.6-24 GHz adjacent band
NSF	RAS	RAS passive	21.5-24.0	User UL	Not Required	Determined proposed isolation criteria for 23.6-24 GHz adjacent band





- Executive Summary
- Compatibility Analyses or Discussion
  - Iridium Compatibility
  - TDRSS Compatibility
  - Audacy Compatibility
- Conclusions







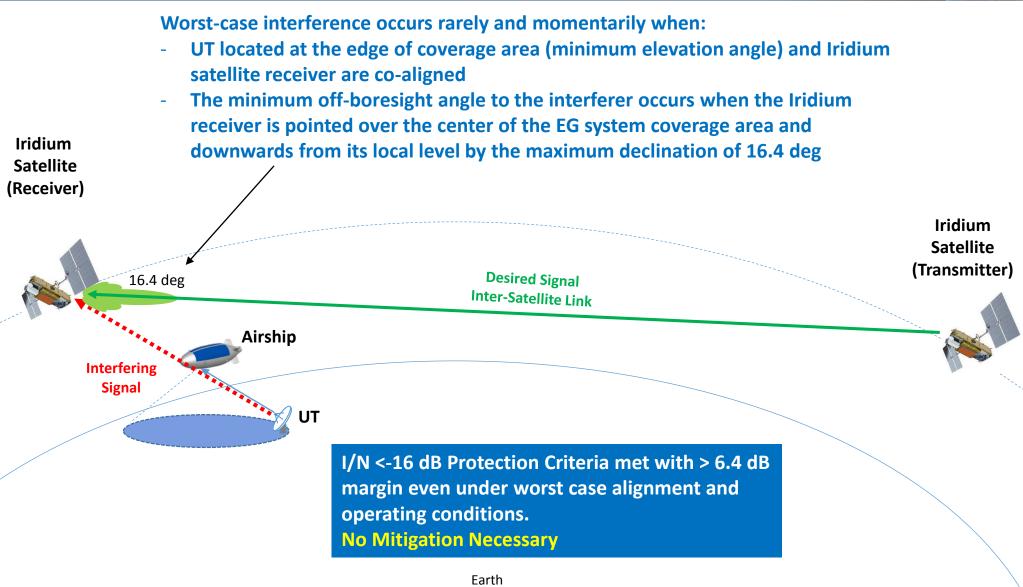
- Compatibility analyses undertaken
  - Iridium protection criteria met under worst case geometry
  - TDRSS protection criteria met under all conditions
  - Audacy not analyzed but should be more benign than Iridium
- Protection easily achieved in each case







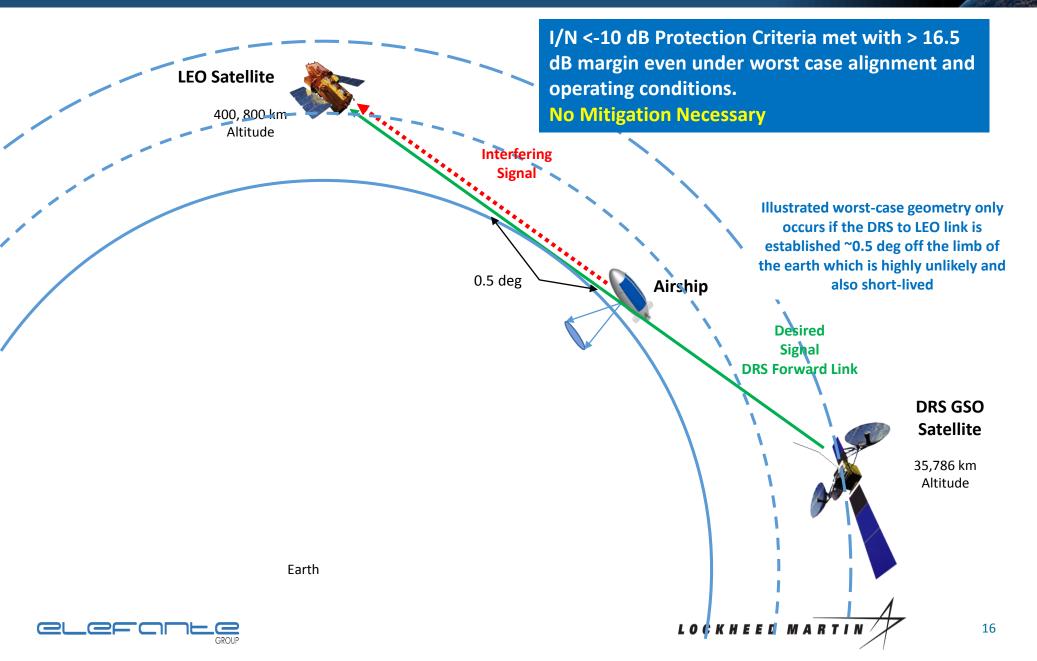
15



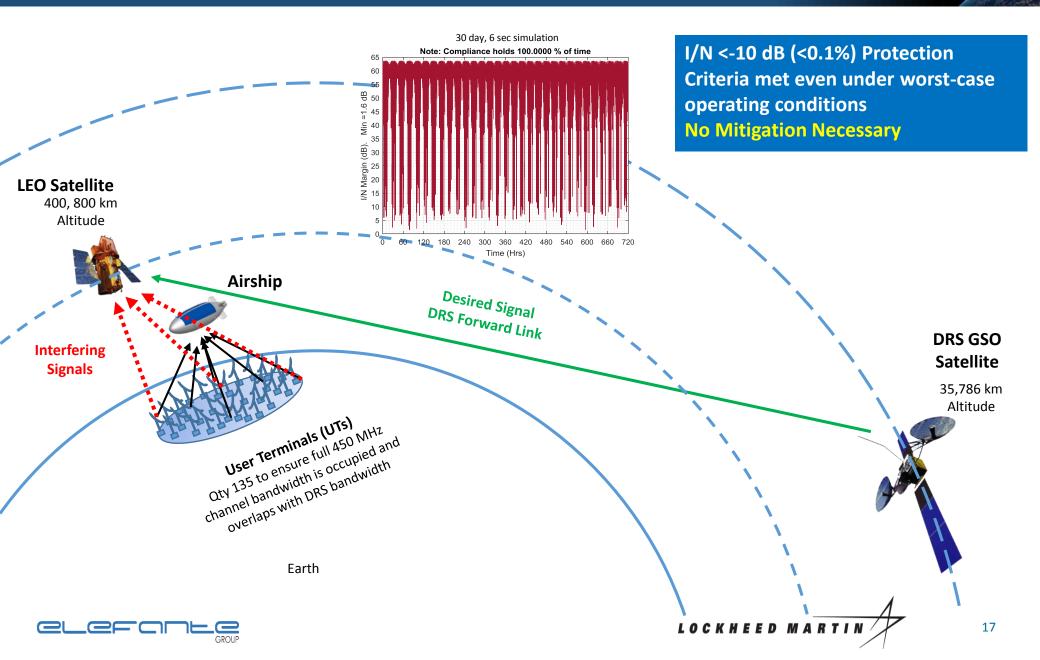


LOCKHEED MARTIN

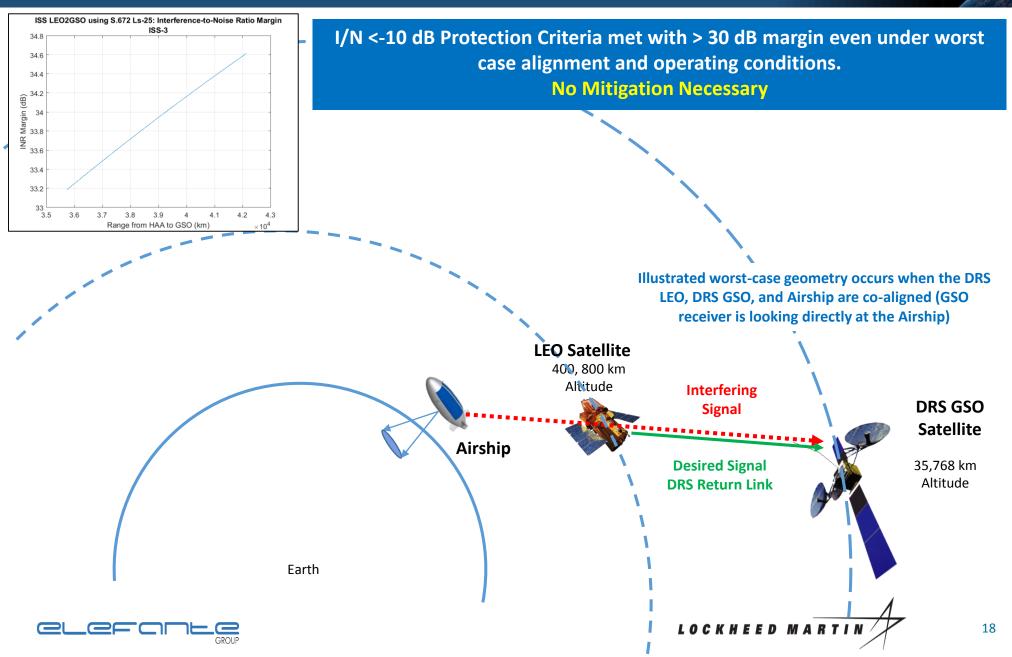
Case 1a) ISS DRS Forward Link at 22.55 -23.55 GHz – Interference from EG System Airship Downlink Interference Geometry & Analysis Results



# Case 1a) ISS DRS Forward Link at 22.55 -23.55 GHz – Interference from EG System User Uplink Interference Geometry & Analysis Results

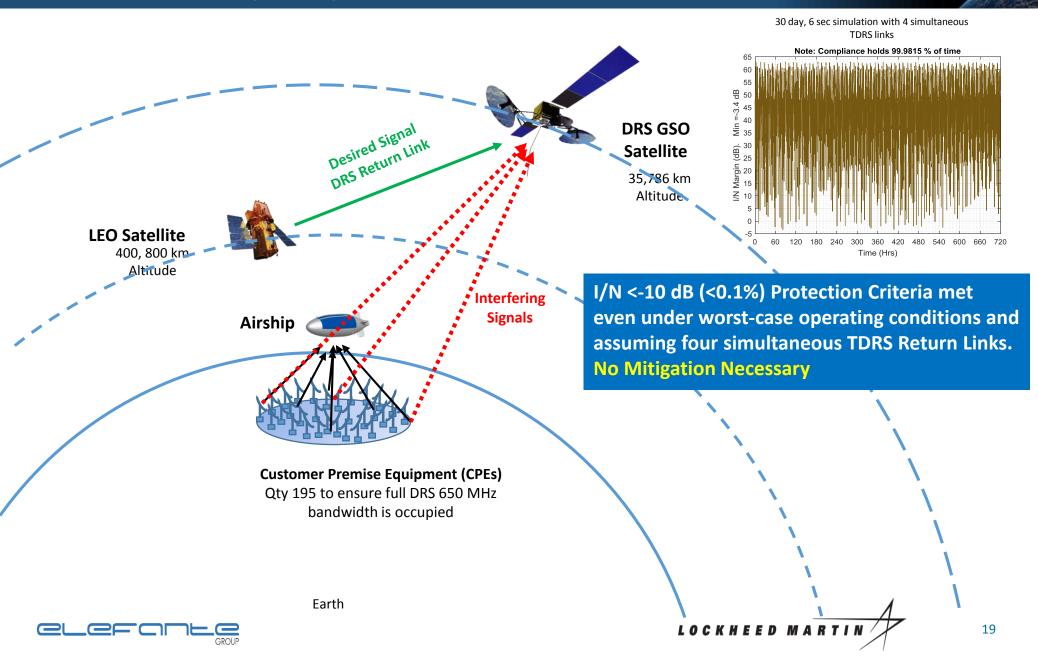


# Case 1b) ISS DRS Return Link at 25.25 – 27.5 GHz – Interference from EG System Airship Downlink Interference Geometry & Analysis Results



### Case 1b) ISS DRS Return Link at 25.25 – 27.5 GHz – Interference from EG System User Uplink

### Interference Geometry & Analysis Results



- Audacy geometry similar to Iridium geometry: SBCS User Terminal uplink has line of sight to LEO satellites
- Interference likely lower
  - Iridium cross-link antennas directed in Iridium orbital plane, at small angle below local horizontal
  - Audacy receivers presumably directed at high elevation angles to track MEO relays, presenting only backlobes to ground
  - Similar low probability of worst case alignment
- Interference analysis to confirm preliminary conclusion requires performance characteristics for Audacy receivers not available in license application
  - Receiver gain patterns
  - Receiver noise floor
  - Receiver pointing





## Petition for Rulemaking

- Scope: Limited to SBCS User Links (21.5-24.0, 25.25-27.5 GHz) and Feeder Links (70/80 GHz)
- Seek new primary FIXED allocations or footnotes in the 23.6-24.00 and 25.25-27.5 GHz bands
  - New allocations could be limited to stratospheric-based communications service (SBCS) operations, if appropriate
- Service and operational rules for non-exclusive systems operating as a FIXED service in both urban and rural areas
- Foundation for SBCS would be compatibility with incumbent operators in shared spectrum
  - Proposed technical rules will ensure compatibility with incumbents in many scenarios (e.g., ISS, EESS, some AMS)
  - Proposed rules would provide for coordination with other Fixed Services in 21.5-23.6 GHz range and in E-Band in fashion consistent with current framework with slight modifications
  - Proposed rules would provide for service-area specific coordination with incumbents where necessary (AMS, EESS, SRS, RAS)

### SBCS offers new technologies and services meriting Section 7 treatment of the Petition and the ensuing rulemaking

- SBCS licensing rules should provide for non-exclusive SBCS assignments
  - Through coordination, multiple SBCS systems can serve the same geography in the same bands
  - No mutual exclusivity
    - In UL bands, would also share with "traditional" Fixed Services
  - SBCS licenses should be granted on a rolling-wide area basis (REAs)
    - STRAPS and User Terminal links (uplinks) should be registered prior to deployment
  - Appropriate rural commitments should be considered
- Bringing-into-use obligations, discontinuance rules, and transfer restrictions
- Licensees can choose to operate as a private carrier or a common carrier





- Continue briefings with Federal and non-Federal stakeholders
- File Petition for Rulemaking
- EG and Lockheed Martin intend to implement experimental licensing plan providing demonstrations of capabilities and compatibility and leading to deployment of airship prototype in next few years



